

# ATV Salmon Stream Xing Assessment Project



The Intersection of people with salmon!

Wasilla Soil & Water Conservation District Chuck Kaucic, District Manager November 18, 2014

#### ATV Salmon Project details



 Made possible with support from Rep Lynn Gattis -KUDOS +

Newest project - ATV trail use

Two- fold objective

- 1) SALMON Protect the resource
- 2) TRAIL USERS Protect the rider's right to responsibly ride

### **Project Goals**



#### 1) Assess ATV Trail Salmon Stream Xings

- 3 prioritized areas
  - Knik River
  - Matanuska River dike
  - Little Su River tribs/watershed across the Schrock Rd bridge

#### 2) Develop a Capital Project list

- Prioritized worst to best
- 3) Outreach/Training

### Partnership Interface



- OHV Goal: minimize degradation of salmon habitat @ trail Xings
  - Objective 11.1 Impacts to salmon & salmon habitat
    - Strategic Action 11.1.1 " ... assess min. of 50% trail intersections by 2018"

- Objective 11.2 Mitigate OHV Use at Streams
  - SA 11.2.2 "ID most impacted...work toward mitigation @ 50% by 2018
  - SA 11.2.3 "...education program... where to ride...least impact on salmon"
  - SA 11.2.4 "Work... to re-route/re-build trails to avoid salmon habitat"

### Project Partners



#### Agency

#### **Community**

ADF&G

MSB

Cities

**USFWS** 

DNR

Div of Forestry

Palmer Soil & Water Conservation District

Mat Su College

Mat Su Trails Council

Community Councils: Big Lake/MeadLakes/Butte

Alaska Trails

Willow Trail Committee

**MSTPF** 

**Homeowners Associations** 

#### Salmon Education



- Salmon present all year!.... Really?
  - Baby salmon live here
- Stream characteristics/profile (ADF&G Brochure)
  - Pool
  - Glide
  - Riffle

### Support field items



- PERMITS, ADF&G brochures
- Maps, compass, GPS
- Clinometer, measuring tapes, spike & lath
- Pack, bunji's
- Apparel all-weather; vest
- Rite in rain, clipboard, penS, data forms
- Camera
- Safety: Cell phone, 1st aid kit, bear spray
- TP; backpack shovel

#### Sites assessed - 2014



- Mat River dike area
- Mat Valley Moose Range head waters of Wasilla Ck
- Permanenti Trail King River
- Knik River
- McRoberts Ck Plumley Maud Trail
- Mud Lake Trail
- Swiftwater Creek Little Su River trib
- Lucille Ck Foothills Blvd
- Deception Creek off 4 ½ mile Rd
- Little Su trib west of Swiftwater
- Moose Creek
- Kings River trail

#### Data Form



- Trail location
- Stream/site
- Track type/width
- Track Surface/impact width (toe/top)
- Pebble count
- Deposition area
- Erosion/rut depth
- Mud/muck
- Scour pools
- Bank materials
- X section
- Site drawing/dimensions/details/comments


# Moose Range #1





# Moose Range #3






# Moose Range #3





# Findings - Nissan Creek






# Moose Xing!!!






### Swiftwater Creek #1





### Matanuska Dike area






# McRoberts Creek/Plumley Maud Trail





# Kings River trib





### Knik River Watershed





# Knik River Uplands





### Incised trails





# Knik River upland holes






### Lucille Creek Powerline





# McRoberts Creek Demo Xing






# Root wads/brush layering





# Hardened low water Xing





### Swiftwater #3





# Bridge





# Bridge limits





#### Summary



- NOTE: Most riders do not belong to a group/difficult to reach
- Riders support salmon
- We MUST develop a respect for riders
- Access & space
- Education/Involvement is key
- Crossing Projects need to be elevated in Agency priorities
- Motorized recreation is not going away/GROWING!

#### Home sweet home...that's all folks!



